



June 2014 Quarterly Report

The John M. McKay Scholarships for Students with Disabilities Program allows parents of students with disabilities to choose the best academic environment for their children. This program provides eligible students the opportunity to attend a participating private school or transfer to another public school. Eligible students include students who have been issued an Individualized Education Plan (IEP) or a 504 Accommodation Plan that is effective for more than 6 months.

This report contains private school and student statistics for the September 2013, November 2013, February and April 2014 2014, payment periods of the 2013-2014 school Percentages vear. are rounded.

-- Next quarterly report will be available: September 2014 --

Florida Department of Education Office of Independent Education and Parental Choice

> Phone: (850) 245-0502 Toll-free Hotline: 1(800) 447-1636 www.floridaschoolchoice.org

McKay Scholarship Payment for Students with IEPs and 504 Plans

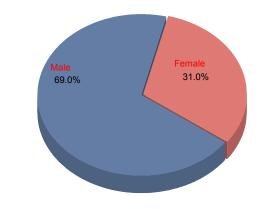
STRICT	DISTRICT NAME	STUDENTS	PERCENT	PAYMENT AMOUNT	PERCEN
1	ALACHUA	279	0.98%	\$1,472,342.38	0.80%
2	BAKER	33	0.12%	\$203,018.00	0.11%
3	BAY	184	0.65%	\$1,264,870.00	0.69%
4	BRADFORD	68	0.24%	\$334,726.94	0.18%
5	BREVARD	1,363	4.80%	\$8,454,354.18	4.60%
6	BROWARD	2,678	9.44%	\$19,105,517.04	10.39%
8	CHARLOTTE	109	0.38%	\$614,293.70	0.33%
9	CITRUS	64	0.23%	\$318,333.53	0.17%
10	CLAY	387	1.36%	\$2,164,044.71	1.18%
11	COLLIER	179	0.63%	\$1,336,195.98	0.73%
12	COLUMBIA	204	0.72%	\$1,145,216.50	0.62%
13	DADE	4,816	16.98%	\$37,156,164.45	20.20%
14	DESOTO	63	0.22%	\$279,591.96	0.15%
15	DIXIE	86	0.30%	\$455,333.87	0.25%
16	DUVAL	3,204	11.29%	\$19,867,260.78	10.80%
17	ESCAMBIA	340	1.20%	\$1,907,803.54	1.04%
18	FLAGLER	56	0.20%	\$326,713.32	0.18%
		50	0.2076	φ <u>5</u> 20,715.52	0.1070
19	FRANKLIN				
20	GADSDEN	72	0.25%	\$341,837.20	0.19%
21	GILCHRIST	53	0.19%	\$259,975.15	0.14%
22	GLADES				
23	GULF	16	0.06%	\$151,001.50	0.08%
24	HAMILTON	16	0.06%	\$75,457.75	0.00%
		10	0.00%	φ <i>ι</i> 0,40 <i>ι</i> . <i>1</i> 0	0.04%
25	HARDEE				
26	HENDRY	42	0.15%	\$199,611.78	0.11%
27	HERNANDO	203	0.72%	\$1,314,254.32	0.71%
28	HIGHLANDS	44	0.16%	\$225,563.28	0.12%
29	HILLSBOROUGH	1,569	5.53%	\$9,555,473.99	5.19%
31	INDIAN RIVER	65	0.23%	\$348,754.83	0.19%
32	JACKSON	14	0.05%	\$89,304.50	0.05%
33	JEFFERSON	13	0.05%	\$71,234.25	0.04%
34	LAFAYETTE				
35	LAKE	384	1.35%	\$1,995,751.57	1.08%
36		411			
	LEE		1.45%	\$2,769,714.72	1.51%
37	LEON	339	1.19%	\$2,158,542.16	1.17%
38	LEVY	119	0.42%	\$552,733.89	0.30%
39	LIBERTY				
40	MADISON				
41	MANATEE	472	1.66%	\$3,541,685.95	1.93%
42	MARION	361	1.27%		1.05%
				\$1,936,211.66	
43	MARTIN	90	0.32%	\$563,366.55	0.31%
44	MONROE				
45	NASSAU	113	0.40%	\$618,765.95	0.34%
46	OKALOOSA	300	1.06%	\$2,066,252.00	1.12%
	OKEECHOBEE				
47		46	0.16%	\$241,158.25	0.13%
48	ORANGE	2,234	7.87%	\$14,980,803.59	8.14%
49	OSCEOLA	635	2.24%	\$3,660,173.33	1.99%
50	PALM BEACH	1,446	5.10%	\$8,869,337.64	4.82%
51	PASCO	684	2.41%	\$4,036,921.68	2.19%
52	PINELLAS	1,190	4.19%	\$6,957,715.91	3.78%
53	POLK	880	3.10%	\$4,673,529.54	2.54%
54	PUTNAM	56	0.20%	\$252,674.50	0.14%
55	ST. JOHNS	230	0.81%	\$1,545,384.14	0.84%
56	ST. LUCIE	228	0.80%	\$1,403,214.00	0.76%
57	SANTA ROSA	77	0.27%	\$443,313.60	0.24%
58	SARASOTA	392	1.38%	\$2,615,569.03	1.42%
59	SEMINOLE	608	2.14%	\$4,216,724.04	2.29%
60	SUMTER	23	0.08%	\$97,835.88	0.05%
61	SUWANNEE	80	0.28%	\$344,497.92	0.19%
62	TAYLOR				
63		18	0.06%	¢00 179 75	0.05%
	UNION		0.06%	\$88,173.75	0.05%
64	VOLUSIA	570	2.01%	\$3,430,315.80	1.86%
65	WAKULLA	29	0.10%	\$125,417.88	0.07%
66	WALTON	16	0.06%	\$97,921.00	0.05%
67	WASHINGTON	22	0.08%	\$149,784.25	0.08%
71		27			
	FLVS-FT	۷۱	0.10%	\$98,553.00	0.05%
72	FAU LAB PBCH				
73	FSU LAB LEON	13	0.05%	\$77,398.84	0.04%
74	FAMU LAB SCH				
/ -					

Note: Blanks indicate less than 11 students per district and are not displayed but calculated in total in order to protect student confidentiality.

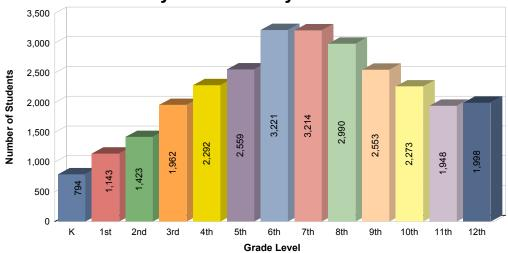
Private Schools by District Serving McKay Students

DIGHTOP NAME DURING DURING DURING 2 BAKER 2 3 BAY 6 4 BRADFORD 54 6 BROWARD 112 8 CHARLOTTE 10 9 CITRUS 5 10 CLAY 17 11 COLUMBIA 7 13 DADE 197 14 DESOTO 1 15 DIXIE 1 16 DUVAL 98 17 ESCAMBIA 16 18 FLAGLER 2 20 GADSDEN 4 21 GILCHRIST 2 22 GLADES 1 23 GULF 1 24 HAMILTON 3 25 HARDEE 1 24 HAMILTON 3 25 HARDEE 1 33 JEFFERSON 1 34<	DISTRICT	DISTRICT NAME	SCHOOLS
2 BAKER 2 3 BAV 6 4 BRADFORD 5 5 BREVARD 112 8 CHARLOTTE 10 9 CITRUS 5 10 CLAY 17 11 COLLIER 14 12 COLUMBIA 7 13 DADE 197 14 DESOTO 1 15 DIXIE 1 16 DUVAL 98 17 ESCAMBIA 16 18 FLAGLER 2 20 GADSDEN 4 21 GILCHRIST 2 22 GLADES 1 23 GULF 1 24 HAMILTON 3 25 HARDEE 1 26 HENDRY 2 27 HERNANDO 10 28 HIGHLANDS 6 31 INDIAN RIVER			
3 BAY 6 4 BRADFORD 5 5 BREVARD 54 6 BROWARD 112 8 CHARLOTTE 10 9 CITRUS 5 10 CLAY 17 11 COLUER 14 12 COLUMBIA 7 13 DADE 197 14 DESOTO 1 15 DIXIE 1 16 DUVAL 98 17 ESCAMBIA 16 18 FLAGLER 2 20 GADSDEN 4 21 GILCHRIST 2 22 GLADES 1 23 GULF 1 24 HAMILTON 3 25 HARDEE 1 26 HENDRY 2 27 HERNANDO 10 28 HIGHLANDS 6 29 HILLISOROROUGH <td></td> <td></td> <td></td>			
4 BRADFORD 5 5 BREVARD 54 6 BROWARD 112 8 CHARLOTTE 10 9 CITRUS 5 10 CLAY 17 11 COLUMBIA 7 13 DADE 197 14 DESOTO 1 15 DIXIE 1 16 DUVAL 98 17 ESCAMBIA 16 18 FLAGLER 2 20 GADSDEN 4 21 GILCHRIST 2 22 GLADES 1 23 GULF 1 24 HAMILTON 3 25 HARDEE 1 26 HENDRY 2 27 HERNANDO 10 28 HIGHLANDS 6 32 JACKSON 1 33 JEFFERSON 1 34 LAFAYETTE </td <td></td> <td></td> <td></td>			
6 BROWARD 112 8 CHARLOTTE 10 9 CITRUS 5 10 CLAY 17 11 COLLIER 14 12 COLUMBIA 7 13 DADE 197 14 DESOTO 1 15 DIXIE 1 16 DUVAL 98 17 ESCAMBIA 16 18 FLAGLER 2 20 GADSDEN 4 21 GILCHRIST 2 22 GLADES 1 23 GULF 1 24 HAMILTON 3 25 HARDEE 1 26 HENDRY 2 27 HERNANDO 10 28 HIGHLANDS 6 31 INDIAN RIVER 6 32 JACKSON 1 33 JEFFERSON 1 34 LAFAY		BRADFORD	5
8 CHARLOTTE 10 9 CITRUS 5 10 CLAY 17 11 COLLIER 14 12 COLUMBIA 7 13 DADE 197 14 DESOTO 1 15 DIXIE 1 16 DUVAL 98 17 ESCAMBIA 16 18 FLAGLER 2 20 GADSDEN 4 21 GILCHRIST 2 22 GLADES 1 23 GULF 1 24 HAMILTON 3 25 HARDEE 1 26 HENDRY 2 27 HERNANDO 10 28 HIGHLANDS 6 30 JEFFERSON 1 34 LAFAYETTE 1 35 LAKE 21 36 LEE 28 37 LEON	5	BREVARD	54
9 CITRUS 5 10 CLAY 17 11 COLLIER 14 12 COLUMBIA 7 13 DADE 197 14 DESOTO 1 15 DIXIE 1 16 DUVAL 98 17 ESCAMBIA 16 18 FLAGLER 2 20 GADSDEN 4 21 GILCHRIST 2 22 GLADES 1 23 GULF 1 24 HAMILTON 3 25 HARDEE 1 26 HENDRY 2 27 HERNANDO 10 28 HIGHLANDS 6 32 JACKSON 1 33 JEFFERSON 1 34 LAFAYETTE 1 35 LAKE 21 36 LEE 28 37 LEON	6	BROWARD	112
10 CLAY 17 11 COLLIER 14 12 COLUMBIA 7 13 DADE 197 14 DESOTO 1 15 DIXIE 1 16 DUVAL 98 17 ESCAMBIA 16 18 FLAGLER 2 20 GADSDEN 4 21 GLCHRIST 2 23 GULF 1 24 HAMILTON 3 25 HARDEE 1 26 HENDRY 2 27 HERNANDO 10 28 HIGHLANDS 6 29 HILLSBOROUGH 62 31 INDIAN RIVER 6 32 JACKSON 1 34 LAFAYETTE 1 35 LAKE 21 36 LEE 28 37 LEON 20 38 LEVY 3 40 MADISON 1 41	8	CHARLOTTE	10
11 COLLIER 14 12 COLUMBIA 7 13 DADE 197 14 DESOTO 1 15 DIXIE 1 16 DUVAL 98 17 ESCAMBIA 16 18 FLAGLER 2 20 GADSDEN 4 21 GILCHRIST 2 22 GLADES 1 23 GULF 1 24 HAMILTON 3 25 HARDEE 1 26 HENDRY 2 27 HERNANDO 10 28 HIGHLANDS 6 32 JACKSON 1 33 JEFFERSON 1 34 LAFAYETTE 1 35 LAKE 21 36 LEE 28 37 LEON 20 38 LEVY 3 40 MADISON 1 41 MANATEE 15 42			
12 COLUMBIA 7 13 DADE 197 14 DESOTO 1 15 DIXIE 1 16 DUVAL 98 17 ESCAMBIA 16 18 FLAGLER 2 20 GADSDEN 4 21 GILCHRIST 2 22 GLADES 1 23 GULF 1 24 HAMILTON 3 25 HARDEE 1 26 HENDRY 2 27 HERNANDO 10 28 HIGHLANDS 6 29 HILLSBOROUGH 62 31 INDIAN RIVER 6 32 JACKSON 1 33 JEFFERSON 1 34 LAKE 21 35 LAKE 21 36 LEE 28 37 LEON 20 38 LEVY 3 40 MADISON 1 41			
13 DADE 197 14 DESOTO 1 15 DIXIE 1 16 DUVAL 98 17 ESCAMBIA 16 18 FLAGLER 2 20 GADSDEN 4 21 GILCHRIST 2 22 GLADES 1 23 GULF 1 24 HAMILTON 3 25 HARDEE 1 26 HENDRY 2 27 HERNANDO 10 28 HIGHLANDS 6 29 HILLSBOROUGH 62 31 INDIAN RIVER 6 32 JACKSON 1 34 LAFAYETTE 1 35 LAKE 21 36 LEE 28 37 LEON 20 38 LEVY 3 40 MADISON 1 41 MANATEE 15 42 MARION 24 43			
14 DESOTO 1 15 DIXIE 1 16 DUVAL 98 17 ESCAMBIA 16 18 FLAGLER 2 20 GADSDEN 4 21 GILCHRIST 2 22 GLADES 1 23 GULF 1 24 HAMILTON 3 25 HARDEE 1 26 HENDRY 2 27 HERNANDO 10 28 HIGHLANDS 6 29 HILLSBOROUGH 62 31 INDIAN RIVER 6 32 JACKSON 1 33 JEFFERSON 1 34 LAFAYETTE 1 35 LAKE 21 36 LEE 28 37 LEON 20 38 LEVY 3 40 MADISON 1 41 MANATEE 15 42 MARTIN 4 44			
15 DIXIE 1 16 DUVAL 98 17 ESCAMBIA 16 18 FLAGLER 2 20 GADSDEN 4 21 GILCHRIST 2 22 GLADES 1 23 GULF 1 24 HAMILTON 3 25 HARDEE 1 26 HENDRY 2 27 HERNANDO 10 28 HIGHLANDS 6 29 HILLSBOROUGH 62 31 INDIAN RIVER 6 32 JACKSON 1 33 JEFFERSON 1 34 LAFAYETTE 1 35 LAKE 21 36 LEE 28 37 LEON 20 38 LEVY 3 40 MADISON 1 41 MANATEE 15 42 MARTIN 4 44 MONROE 1 45			
16 DUVAL 98 17 ESCAMBIA 16 18 FLAGLER 2 20 GADSDEN 4 21 GILCHRIST 2 23 GULF 1 24 HAMILTON 3 25 HARDEE 1 26 HENDRY 2 27 HERNANDO 10 28 HIGHLANDS 6 29 HILLSBOROUGH 62 31 INDIAN RIVER 6 32 JACKSON 1 33 JEFFERSON 1 34 LAFAYETTE 1 35 LAKE 21 36 LEE 28 37 LEON 20 38 LEVY 3 40 MADISON 1 41 MANRIN 4 42 MARTIN 4 44 MONROE 1 45 NASAU<			
17 ESCAMBIA 16 18 FLAGLER 2 20 GADSDEN 4 21 GILCHRIST 2 22 GLADES 1 23 GULF 1 24 HAMILTON 3 25 HARDEE 1 26 HENDRY 2 27 HERNANDO 10 28 HIGHLANDS 6 29 HILLSBOROUGH 62 31 INDIAN RIVER 6 32 JACKSON 1 33 JEFFERSON 1 34 LAFAYETTE 1 35 LAKE 21 36 LEE 28 37 LEON 20 38 LEVY 3 40 MADISON 1 41 MANTIN 4 44 MONROE 1 45 NASSAU 6 46 OKALOOSA 8 47 OKEECHOBEE 2 48 </td <td></td> <td></td> <td></td>			
18 FLAGLER 2 20 GADSDEN 4 21 GILCHRIST 2 22 GLADES 1 23 GULF 1 24 HAMILTON 3 25 HARDEE 1 26 HENDRY 2 27 HERNANDO 10 28 HIGHLANDS 6 29 HILLSBOROUGH 62 31 INDIAN RIVER 6 32 JACKSON 1 33 JEFFERSON 1 34 LAFAYETTE 1 35 LAKE 21 36 LEE 28 37 LEON 20 38 LEVY 3 40 MADISON 1 41 MANATEE 15 42 MARION 24 43 MARTIN 4 44 MOROE 1 45 NASSAU 6 46 OKALOOSA 8 47			
20 GADSDEN 4 21 GILCHRIST 2 22 GLADES 1 23 GULF 1 24 HAMILTON 3 25 HARDEE 1 26 HENDRY 2 27 HERNANDO 10 28 HIGHLANDS 6 30 JACKSON 1 31 INDIAN RIVER 6 32 JACKSON 1 33 JEFFERSON 1 34 LAFAYETTE 1 35 LAKE 21 36 LEE 28 37 LEON 20 38 LEVY 3 40 MADISON 1 41 MANATEE 15 42 MARION 24 43 MARTIN 4 44 MONROE 1 45 NASSAU 6 46 OKALOOSA 8 51 PASCO 24 52 <			
22 GLADES 1 23 GULF 1 24 HAMILTON 3 25 HARDEE 1 26 HENDRY 2 27 HERNANDO 10 28 HIGHLANDS 6 29 HILLSBOROUGH 62 31 INDIAN RIVER 6 32 JACKSON 1 33 JEFFERSON 1 34 LAFAYETTE 1 35 LAKE 21 36 LEE 28 37 LEON 20 38 LEVY 3 40 MADISON 1 41 MANTIN 4 42 MARION 24 43 MARTIN 4 44 MONROE 1 45 NASSAU 6 46 OKALOOSA 8 47 OKEECHOBEE 2 48 ORANGE 9 54 PUTNAM 3 55			
23 GULF 1 24 HARDEE 1 26 HENDRY 2 27 HERNANDO 10 28 HIGHLANDS 6 29 HILLSBOROUGH 62 31 INDIAN RIVER 6 32 JACKSON 1 33 JEFFERSON 1 34 LAFAYETTE 1 35 LAKE 21 36 LEE 28 37 LEON 20 38 LEVY 3 40 MADISON 1 41 MANATEE 15 42 MARION 24 43 MARTIN 4 44 MONROE 1 45 NASSAU 6 46 OKALOOSA 8 47 OKEECHOBEE 2 48 ORANGE 94 49 OSCEOLA 24 50 PALM BEACH 58 51 PASCO 24 52<	21	GILCHRIST	2
24 HAMILTON 3 25 HARDEE 1 26 HENDRY 2 27 HERNANDO 10 28 HIGHLANDS 6 29 HILLSBOROUGH 62 31 INDIAN RIVER 6 32 JACKSON 1 33 JEFFERSON 1 34 LAFAYETTE 1 35 LAKE 21 36 LEE 28 37 LEON 20 38 LEVY 3 40 MADISON 1 41 MANTIN 4 42 MARION 24 43 MARTIN 4 44 MONROE 1 45 NASSAU 6 46 OKALOOSA 8 47 OKEECHOBEE 2 48 ORANGE 94 49 OSCEOLA 24 50 PALM BEACH 58 51 PASCO 24 5	22	GLADES	1
25 HARDEE 1 26 HENDRY 2 27 HERNANDO 10 28 HIGHLANDS 6 29 HILLSBOROUGH 62 31 INDIAN RIVER 6 32 JACKSON 1 33 JEFFERSON 1 34 LAFAYETTE 1 35 LAKE 21 36 LEE 28 37 LEON 20 38 LEVY 3 40 MADISON 1 41 MANATEE 15 42 MARION 24 43 MARTIN 4 44 MONROE 1 45 NASSAU 6 46 OKALOOSA 8 47 OKEECHOBEE 2 48 <orange< td=""> 94 49 OSCEOLA 24 50 PALM BEACH 58 51 PASCO 24 52 PINELLAS 68 53</orange<>			
26 HENDRY 2 27 HERNANDO 10 28 HIGHLANDS 6 29 HILLSBOROUGH 62 31 INDIAN RIVER 6 32 JACKSON 1 33 JEFFERSON 1 34 LAFAYETTE 1 35 LAKE 21 36 LEE 28 37 LEON 20 38 LEVY 3 40 MADISON 1 41 MANATEE 15 42 MARION 24 43 MARTIN 4 44 MONROE 1 45 NASSAU 6 46 OKALOSA 8 47 OKEECHOBEE 2 48 ORANGE 94 49 OSCEOLA 24 50 PALM BEACH 58 51 PASCO 24 52 <t< td=""><td></td><td>HAMILTON</td><td></td></t<>		HAMILTON	
27 HERNANDO 10 28 HIGHLANDS 6 29 HILLSBOROUGH 62 31 INDIAN RIVER 6 32 JACKSON 1 33 JEFFERSON 1 34 LAFAYETTE 1 35 LAKE 21 36 LEE 28 37 LEON 20 38 LEVY 3 40 MADISON 1 41 MANATEE 15 42 MARTIN 4 44 MONROE 1 45 NASSAU 6 46 OKALOOSA 8 47 OKEECHOBEE 2 48 <orange< td=""> 94 49 49 OSCEOLA 24 50 PALM BEACH 58 51 PASCO 24 52 PINELLAS 68 53 POLK 39 54 PUTNAM 3 55 ST. JOHNS 9</orange<>			
28 HIGHLANDS 6 29 HILLSBOROUGH 62 31 INDIAN RIVER 6 32 JACKSON 1 33 JEFFERSON 1 34 LAFAYETTE 1 35 LAKE 21 36 LEE 28 37 LEON 20 38 LEVY 3 40 MADISON 1 41 MANATEE 15 42 MARION 24 43 MARTIN 4 44 MONROE 1 45 NASSAU 6 46 OKALOOSA 8 47 OKEECHOBEE 2 48 ORANGE 94 49 OSCEOLA 24 50 PALM BEACH 58 51 PASCO 24 52 PINELLAS 68 53 POLK 39 54 PUTNAM 3 55 ST. JOHNS 9 <td< td=""><td></td><td></td><td></td></td<>			
29 HILLSBOROUGH 62 31 INDIAN RIVER 6 32 JACKSON 1 33 JEFFERSON 1 34 LAFAYETTE 1 35 LAKE 21 36 LEE 28 37 LEON 20 38 LEVY 3 40 MADISON 1 41 MANATEE 15 42 MARION 24 43 MARTIN 4 44 MONROE 1 45 NASSAU 6 46 OKALOOSA 8 47 OKEECHOBEE 2 48<			
31 INDIAN RIVER 6 32 JACKSON 1 33 JEFFERSON 1 34 LAFAYETTE 1 35 LAKE 21 36 LEE 28 37 LEON 20 38 LEVY 3 40 MADISON 1 41 MANATEE 15 42 MARION 24 43 MARTIN 4 44 MONROE 1 45 NASSAU 6 46 OKALOOSA 8 47 OKEECHOBEE 2 48 ORANGE 94 49 OSCEOLA 24 50 PALM BEACH 58 51 PASCO 24 52 PINELLAS 68 53 POLK 39 54 PUTNAM 3 55 ST. JOHNS 9 56 ST. LUCIE 11 57 SANTA ROSA 4 5			
32 JACKSON 1 33 JEFFERSON 1 34 LAFAYETTE 1 35 LAKE 21 36 LEE 28 37 LEON 20 38 LEVY 3 40 MADISON 1 41 MANATEE 15 42 MARION 24 43 MARTIN 4 44 MONROE 1 45 NASSAU 6 46 OKALOSA 8 47 OKEECHOBEE 2 48<			
33 JEFFERSON 1 34 LAFAYETTE 1 35 LAKE 21 36 LEE 28 37 LEON 20 38 LEVY 3 40 MADISON 1 41 MANTEE 15 42 MARION 24 43 MARTIN 4 44 MONROE 1 45 NASSAU 6 46 OKALOOSA 8 47 OKEECHOBEE 2 48 ORANGE 94 49 OSCEOLA 24 50 PALM BEACH 58 51 PASCO 24 52 PINELLAS 68 53 POLK 39 54 PUTNAM 3 55 ST. JOHNS 9 56 ST. LUCIE 11 57 SANTA ROSA 4 58 SARASOTA 30 59 SEMINOLE 34 60<			
34 LAFAYETTE 1 35 LAKE 21 36 LEE 28 37 LEON 20 38 LEVY 3 40 MADISON 1 41 MANATEE 15 42 MARION 24 43 MARTIN 4 44 MONROE 1 45 NASSAU 6 46 OKALOOSA 8 47 OKEECHOBEE 2 48 ORANGE 94 49 OSCEOLA 24 50 PALM BEACH 58 51 PASCO 24 52 PINELLAS 68 53 POLK 39 54 PUTNAM 3 55 ST. JOHNS 9 56 ST. LUCIE 11 57 SANTA ROSA 4 60 SUMTER 1 61 SUWANNEE 2 62 TAYLOR 1 64			
35 LAKE 21 36 LEE 28 37 LEON 20 38 LEVY 3 40 MADISON 1 41 MANATEE 15 42 MARION 24 43 MARTIN 4 44 MONROE 1 45 NASSAU 6 46 OKALOSA 8 47 OKEECHOBEE 2 48 ORANGE 94 49 OSCEOLA 24 50 PALM BEACH 58 51 PASCO 24 52 PINELLAS 68 53 POLK 39 54 PUTNAM 3 55 ST. JOHNS 9 56 ST. LUCIE 11 57 SANTA ROSA 4 58 SARASOTA 30 59 SEMINOLE 34 60 SUMTER 1 61 SUWANNEE 2 62			
37 LEON 20 38 LEVY 3 40 MADISON 1 41 MANATEE 15 42 MARION 24 43 MARTIN 4 44 MONROE 1 45 NASSAU 6 46 OKALOOSA 8 47 OKEECHOBEE 2 48 ORANGE 94 49 OSCEOLA 24 50 PALM BEACH 58 51 PASCO 24 52 PINELLAS 68 53 POLK 39 54 PUTNAM 3 55 ST. JOHNS 9 56 ST. LUCIE 11 57 SANTA ROSA 4 58 SARASOTA 30 59 SEMINOLE 34 60 SUMTER 1 61 SUWANNEE 2 62 <td< td=""><td></td><td></td><td></td></td<>			
38 LEVY 3 40 MADISON 1 41 MANATEE 15 42 MARION 24 43 MARTIN 4 44 MONROE 1 45 NASSAU 6 46 OKALOOSA 8 47 OKEECHOBEE 2 48 ORANGE 94 49 OSCEOLA 24 50 PALM BEACH 58 51 PASCO 24 52 PINELLAS 68 53 POLK 39 54 PUTNAM 3 55 ST. JOHNS 9 56 ST. LUCIE 11 57 SANTA ROSA 4 60 SUMTER 1 61 SUWANNEE 2 62 TAYLOR 1 63 UNION 2 64 VOLUSIA 39 65 WAK			
40 MADISON 1 41 MANATEE 15 42 MARION 24 43 MARTIN 4 44 MONROE 1 45 NASSAU 6 46 OKALOOSA 8 47 OKEECHOBEE 2 48 ORANGE 94 49 OSCEOLA 24 50 PALM BEACH 58 51 PASCO 24 52 PINELLAS 68 53 POLK 39 54 PUTNAM 3 55 ST. JOHNS 9 56 ST. LUCIE 11 57 SANTA ROSA 4 58 SARASOTA 30 59 SEMINOLE 34 60 SUMTER 1 61 SUWANNEE 2 62 TAYLOR 1 63 UNION 2 64 VOLUSIA 39 65 WAKULLA 2 <t< td=""><td>37</td><td>LEON</td><td>20</td></t<>	37	LEON	20
41 MANATEE 15 42 MARION 24 43 MARTIN 4 44 MONROE 1 45 NASSAU 6 46 OKALOOSA 8 47 OKEECHOBEE 2 48 ORANGE 94 49 OSCEOLA 24 50 PALM BEACH 58 51 PASCO 24 52 PINELLAS 68 53 POLK 39 54 PUTNAM 3 55 ST. JOHNS 9 56 ST. LUCIE 11 57 SANTA ROSA 4 60 SUMTER 1 61 SUWANNEE 2 62 TAYLOR 1 63 UNION 2 64 VOLUSIA 39 65 WAKULLA 2 66 WALTON 2 67 WASHINGTON 1	38		3
42 MARION 24 43 MARTIN 4 44 MONROE 1 45 NASSAU 6 46 OKALOOSA 8 47 OKEECHOBEE 2 48 ORANGE 94 49 OSCEOLA 24 50 PALM BEACH 58 51 PASCO 24 52 PINELLAS 68 53 POLK 39 54 PUTNAM 3 55 ST. JOHNS 9 56 ST. LUCIE 11 57 SANTA ROSA 4 460 SUMTER 1 61 SUWANNEE 2 62 TAYLOR 1 63 UNION 2 64 VOLUSIA 39 65 WAKULLA 2 66 WALTON 2 67 WASHINGTON 1			
43 MARTIN 4 44 MONROE 1 45 NASSAU 6 46 OKALOOSA 8 47 OKEECHOBEE 2 48 ORANGE 94 49 OSCEOLA 24 50 PALM BEACH 58 51 PASCO 24 52 PINELLAS 68 53 POLK 39 54 PUTNAM 3 55 ST. JOHNS 9 56 ST. LUCIE 11 57 SANTA ROSA 4 58 SARASOTA 30 59 SEMINOLE 34 60 SUMTER 1 61 SUWANNEE 2 62 TAYLOR 1 63 UNION 2 64 VOLUSIA 39 65 WAKULLA 2 66 WALTON 2 67 WASHINGTON 1			
44 MONROE 1 45 NASSAU 6 46 OKALOOSA 8 47 OKEECHOBEE 2 48 ORANGE 94 49 OSCEOLA 24 50 PALM BEACH 58 51 PASCO 24 52 PINELLAS 68 53 POLK 39 54 PUTNAM 3 55 ST. JOHNS 9 56 ST. LUCIE 11 57 SANTA ROSA 4 58 SARASOTA 30 59 SEMINOLE 34 60 SUMTER 1 61 SUWANNEE 2 62 TAYLOR 1 63 UNION 2 64 VOLUSIA 39 65 WAKULLA 2 66 WALTON 2 67 WASHINGTON 1			
45 NASSAU 6 46 OKALOOSA 8 47 OKEECHOBEE 2 48 ORANGE 94 49 OSCEOLA 24 50 PALM BEACH 58 51 PASCO 24 52 PINELLAS 68 53 POLK 39 54 PUTNAM 3 55 ST. JOHNS 9 56 ST. LUCIE 11 57 SANTA ROSA 4 58 SARASOTA 30 59 SEMINOLE 34 60 SUMTER 1 61 SUWANNEE 2 62 TAYLOR 1 63 UNION 2 64 VOLUSIA 39 65 WAKULLA 2 66 WALTON 2 67 WASHINGTON 1			
46 OKALOOSA 8 47 OKEECHOBEE 2 48 ORANGE 94 49 OSCEOLA 24 50 PALM BEACH 58 51 PASCO 24 52 PINELLAS 68 53 POLK 39 54 PUTNAM 3 55 ST. JOHNS 9 56 ST. LUCIE 11 57 SANTA ROSA 4 58 SARASOTA 30 59 SEMINOLE 34 60 SUMTER 1 61 SUWANNEE 2 62 TAYLOR 1 63 UNION 2 64 VOLUSIA 39 65 WAKULLA 2 66 WALTON 2 67 WASHINGTON 1			
47 OKEECHOBEE 2 48 ORANGE 94 49 OSCEOLA 24 50 PALM BEACH 58 51 PASCO 24 52 PINELLAS 68 53 POLK 39 54 PUTNAM 3 55 ST. JOHNS 9 56 ST. LUCIE 11 57 SANTA ROSA 4 58 SARASOTA 30 59 SEMINOLE 34 60 SUMTER 1 61 SUWANNEE 2 62 TAYLOR 1 63 UNION 2 64 VOLUSIA 39 65 WAKULLA 2 66 WALTON 2 67 WASHINGTON 1			
48 ORANGE 94 49 OSCEOLA 24 50 PALM BEACH 58 51 PASCO 24 52 PINELLAS 68 53 POLK 39 54 PUTNAM 3 55 ST. JOHNS 9 56 ST. LUCIE 11 57 SANTA ROSA 4 58 SARASOTA 30 59 SEMINOLE 34 60 SUMTER 1 61 SUWANNEE 2 62 TAYLOR 1 63 UNION 2 64 VOLUSIA 39 65 WAKULLA 2 66 WALTON 2 67 WASHINGTON 1			
49 OSCEOLA 24 50 PALM BEACH 58 51 PASCO 24 52 PINELLAS 68 53 POLK 39 54 PUTNAM 3 55 ST. JOHNS 9 56 ST. LUCIE 11 57 SANTA ROSA 4 58 SARASOTA 30 59 SEMINOLE 34 60 SUMTER 1 61 SUWANNEE 2 62 TAYLOR 1 63 UNION 2 64 VOLUSIA 39 65 WAKULLA 2 66 WALTON 2 67 WASHINGTON 1			
50 PALM BEACH 58 51 PASCO 24 52 PINELLAS 68 53 POLK 39 54 PUTNAM 3 55 ST. JOHNS 9 56 ST. LUCIE 11 57 SANTA ROSA 4 58 SARASOTA 30 59 SEMINOLE 34 60 SUMTER 1 61 SUWANNEE 2 62 TAYLOR 1 63 UNION 2 64 VOLUSIA 39 65 WAKULLA 2 66 WALTON 2 67 WASHINGTON 1			
51 PASCO 24 52 PINELLAS 68 53 POLK 39 54 PUTNAM 3 55 ST. JOHNS 9 56 ST. LUCIE 11 57 SANTA ROSA 4 58 SARASOTA 30 59 SEMINOLE 34 60 SUMTER 1 61 SUWANNEE 2 62 TAYLOR 1 63 UNION 2 64 VOLUSIA 39 65 WAKULLA 2 66 WALTON 2 67 WASHINGTON 1			
53 POLK 39 54 PUTNAM 3 55 ST. JOHNS 9 56 ST. LUCIE 11 57 SANTA ROSA 4 58 SARASOTA 30 59 SEMINOLE 34 60 SUMTER 1 61 SUWANNEE 2 62 TAYLOR 1 63 UNION 2 64 VOLUSIA 39 65 WAKULLA 2 66 WALTON 2 67 WASHINGTON 1			
54 PUTNAM 3 55 ST. JOHNS 9 56 ST. LUCIE 11 57 SANTA ROSA 4 58 SARASOTA 30 59 SEMINOLE 34 60 SUMTER 1 61 SUWANNEE 2 62 TAYLOR 1 63 UNION 2 64 VOLUSIA 39 65 WAKULLA 2 66 WALTON 2 67 WASHINGTON 1			
55 ST. JOHNS 9 56 ST. LUCIE 11 57 SANTA ROSA 4 58 SARASOTA 30 59 SEMINOLE 34 60 SUMTER 1 61 SUWANNEE 2 62 TAYLOR 1 63 UNION 2 64 VOLUSIA 39 65 WAKULLA 2 66 WALTON 2 67 WASHINGTON 1			
56 ST. LUCIE 11 57 SANTA ROSA 4 58 SARASOTA 30 59 SEMINOLE 34 60 SUMTER 1 61 SUWANNEE 2 62 TAYLOR 1 63 UNION 2 64 VOLUSIA 39 65 WAKULLA 2 66 WALTON 2 67 WASHINGTON 1			
57 SANTA ROSA 4 58 SARASOTA 30 59 SEMINOLE 34 60 SUMTER 1 61 SUWANNEE 2 62 TAYLOR 1 63 UNION 2 64 VOLUSIA 39 65 WAKULLA 2 66 WALTON 2 67 WASHINGTON 1			
58 SARASOTA 30 59 SEMINOLE 34 60 SUMTER 1 61 SUWANNEE 2 62 TAYLOR 1 63 UNION 2 64 VOLUSIA 39 65 WAKULLA 2 66 WALTON 2 67 WASHINGTON 1			
59 SEMINOLE 34 60 SUMTER 1 61 SUWANNEE 2 62 TAYLOR 1 63 UNION 2 64 VOLUSIA 39 65 WAKULLA 2 66 WALTON 2 67 WASHINGTON 1			
60 SUMTER 1 61 SUWANNEE 2 62 TAYLOR 1 63 UNION 2 64 VOLUSIA 39 65 WAKULLA 2 66 WALTON 2 67 WASHINGTON 1			
61 SUWANNEE 2 62 TAYLOR 1 63 UNION 2 64 VOLUSIA 39 65 WAKULLA 2 66 WALTON 2 67 WASHINGTON 1			
62 TAYLOR 1 63 UNION 2 64 VOLUSIA 39 65 WAKULLA 2 66 WALTON 2 67 WASHINGTON 1			
63 UNION 2 64 VOLUSIA 39 65 WAKULLA 2 66 WALTON 2 67 WASHINGTON 1			
64 VOLUSIA 39 65 WAKULLA 2 66 WALTON 2 67 WASHINGTON 1			
66 WALTON 2 67 WASHINGTON 1		VOLUSIA	
67 WASHINGTON 1			
TOTAL: 63 1,248			
	TOTAL:	63	1,248

McKay Enrollment by Gender

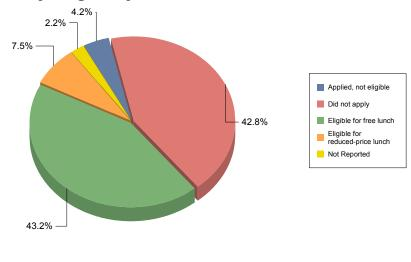


GENDER	STUDENTS	PERCENTAGE
Male	19,581	69.0%
Female	8,789	31.0%
Total:	28,370	100.0%



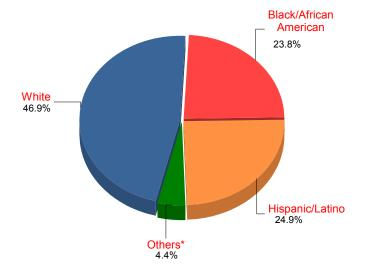
McKay Enrollment by Grade Level

GRADE LEVEL	STUDENTS	PERCENTAGE
К	794	2.8%
1st	1,143	4.0%
2nd	1,423	5.0%
3rd	1,962	6.9%
4th	2,292	8.1%
5th	2,559	9.0%
6th	3,221	11.4%
7th	3,214	11.3%
8th	2,990	10.5%
9th	2,553	9.0%
10th	2,273	8.0%
11th	1,948	6.9%
12th	1,998	7.0%
Total:	28,370	100.0%



McKay Eligibility for Free/Reduced-Price Lunch

LUNCH PROGRAMS	STUDENTS	PERCENTAGE
Applied, not eligible	1,205	4.2%
Did not apply	12,151	42.8%
Eligible for free lunch	12,243	43.2%
Eligible for reduced-price lunch	2,141	7.5%
Not Reported	630	2.2%
Total:	28,370	100.0%

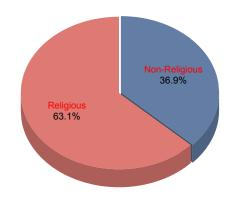


McKay Race/Ethnicity

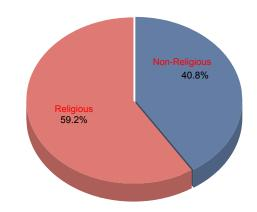
RACE	STUDENTS	PERCENTAGE
White	13,300	46.9%
Black/African American	6,765	23.8%
Hispanic/Latino	7,066	24.9%
Others*	1,239	4.4%
Total:	28,370	100.0%

*"Others" includes students who are American Indian or Alaskan Native , Asian, Native Hawaiian or Other Pacific Islander, Multiracial, and Race Not Reported.

Private School by Type Participating in McKay Scholarship Program

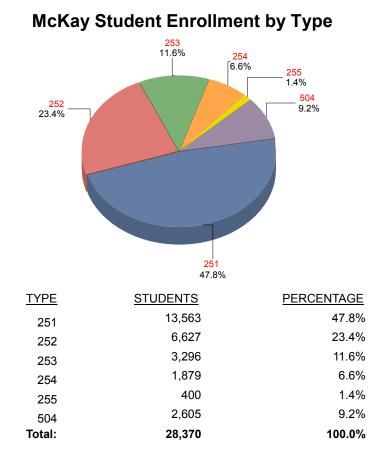


McKay Enrollment by Type of Private School

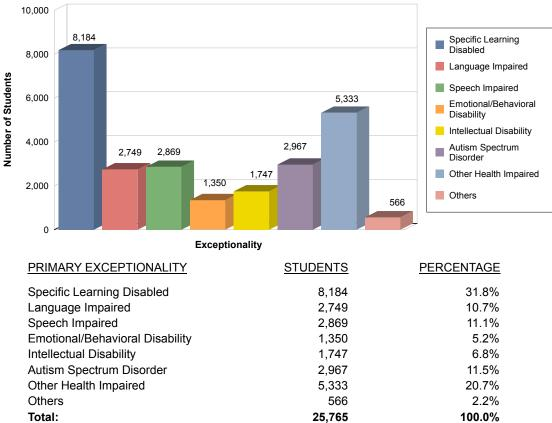


SCHOOL TYPE	<u>SCHOOLS</u>	<u>%</u>	STUDENTS	<u>%</u>
Non-Religious	460	36.9%	11,715	40.8%
Religious	788	63.1%	16,994	59.2%
Total:	1,248	100.0%	28,709 *	100.0%

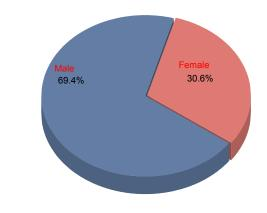
* Indicates that 339 students (duplicated) attended more than one school (religious and non-religious) during the September 2013, November 2013, February 2014, and April 2014 payment periods.



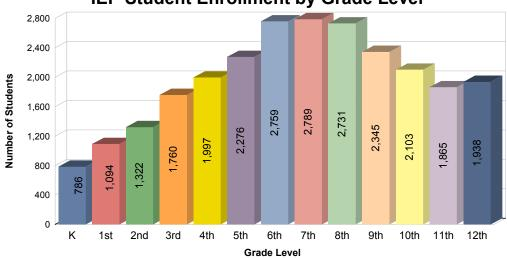
IEP Student Enrollment by Primary Exceptionality



IEP Student Enrollment by Gender

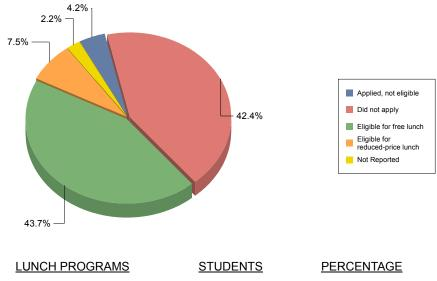


GENDER	STUDENTS	PERCENTAGE
Male	17,885	69.4%
Female	7,880	30.6%
Total:	25,765	100.0%



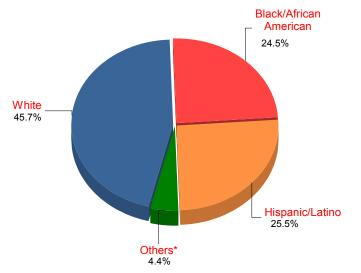
IEP Student Enrollment by Grade Level

GRADE LEVEL	STUDENTS	PERCENTAGE
К	786	3.1%
1st	1,094	4.2%
2nd	1,322	5.1%
3rd	1,760	6.8%
4th	1,997	7.8%
5th	2,276	8.8%
6th	2,759	10.7%
7th	2,789	10.8%
8th	2,731	10.6%
9th	2,345	9.1%
10th	2,103	8.2%
11th	1,865	7.2%
12th	1,938	7.5%
Total:	25,765	100.0%



IEP Student Eligibility for Free/Reduced-Price Lunch

LUNCH PROGRAMS	STUDENTS	PERCENTAGE
Applied, not eligible	1,075	4.2%
Did not apply	10,918	42.4%
Eligible for free lunch	11,248	43.7%
Eligible for reduced-price lunch	1,945	7.5%
Not Reported	579	2.2%
Total:	25,765	100.0%

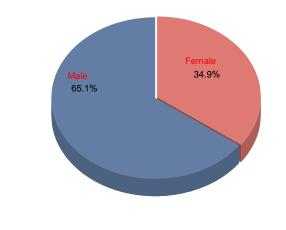


IEP Student Race/Ethnicity

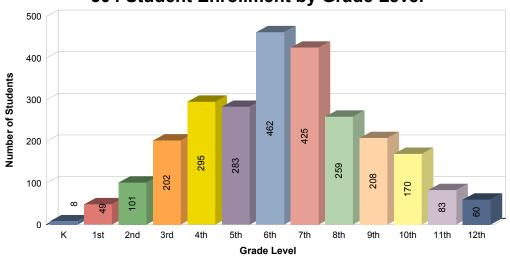
RACE	STUDENTS	PERCENTAGE
White	11,767	45.7%
Black/African American	6,300	24.5%
Hispanic/Latino	6,576	25.5%
Others*	1,122	4.4%
Total:	25,765	100.0%

*"Others" includes students who are American Indian or Alaskan Native , Asian, Native Hawaiian or Other Pacific Islander, Multiracial, and Race Not Reported.

504 Student Enrollment by Gender

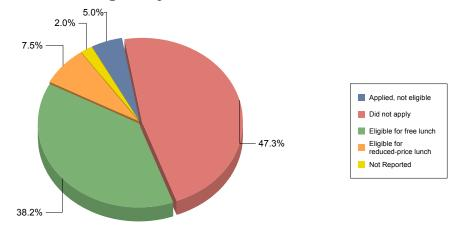


GENDER	STUDENTS	PERCENTAGE
Male	1,696	65.1%
Female	909	34.9%
Total:	2,605	100.0%



504 Student Enrollment by Grade Level

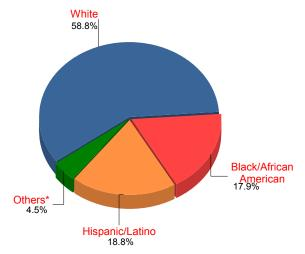
GRADE LEVEL	STUDENTS	PERCENTAGE
К	8	0.3%
1st	49	1.9%
2nd	101	3.9%
3rd	202	7.8%
4th	295	11.3%
5th	283	10.9%
6th	462	17.7%
7th	425	16.3%
8th	259	9.9%
9th	208	8.0%
10th	170	6.5%
11th	83	3.2%
12th	60	2.3%
Total:	2,605	100.0%



504 Student Eligibility for Free/Reduced-Price Lunch

LUNCH PROGRAMS	STUDENTS	PERCENTAGE
Applied, not eligible	130	5.0%
Did not apply	1,233	47.3%
Eligible for free lunch	995	38.2%
Eligible for reduced-price lunch	196	7.5%
Not Reported	51	2.0%
Total:	2,605	100.0%





RACE	STUDENTS	PERCENTAGE
White	1,533	58.8%
Black/African American	465	17.9%
Hispanic/Latino	490	18.8%
Others*	117	4.5%
Total:	2,605	100.0%

*"Others" includes students who are Asian, American Indian or Alaskan Native, Native Hawaiian or Other Pacific Islander, Multiracial, and Race Not Reported.

DISTRICT	DISTRICT NAME	SCHOOLS
1	ALACHUA	17
2	BAKER	2
3	BAY	2
4	BRADFORD	3
5	BREVARD	31
6	BROWARD	39
8	CHARLOTTE	8
9	CITRUS	5
10	CLAY	9
11	COLLIER	7
12	COLUMBIA	4
13	DADE	80
14	DESOTO	1
15	DIXIE	1
16	DUVAL	67
17	ESCAMBIA	9
18	FLAGLER	2
20	GADSDEN	2
21	GILCHRIST	2
24	HAMILTON	1
25	HARDEE	1
26	HENDRY	1
27	HERNANDO	6
28	HIGHLANDS	4
29	HILLSBOROUGH	45
31	INDIAN RIVER	4
33	JEFFERSON	1
35	LAKE	13
36	LEE	19
37	LEON	9
38	LEVY	3
41	MANATEE	7
42	MARION	14
43	MARTIN	2
44	MONROE	1
45	NASSAU	4
46	OKALOOSA	4
47	OKEECHOBEE	1
48	ORANGE	57
49	OSCEOLA	19
50	PALM BEACH	37
51	PASCO	20
52	PINELLAS	51
53	POLK	33
54	PUTNAM	3
55 56	ST. JOHNS	6
56 57	ST. LUCIE	5
57	SANTA ROSA	3
58 59	SARASOTA SEMINOLE	16 25
59 60	SUMTER	25 1
61	SUWANNEE	2
64	VOLUSIA	21
64 65	WAKULLA	21
67	WARULLA	1
TOTAL:	55	732
IUIAL.	55	132

Private Schools by District Serving 504 Students